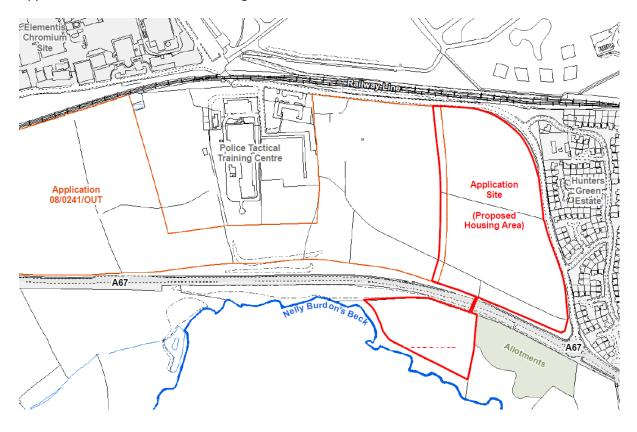
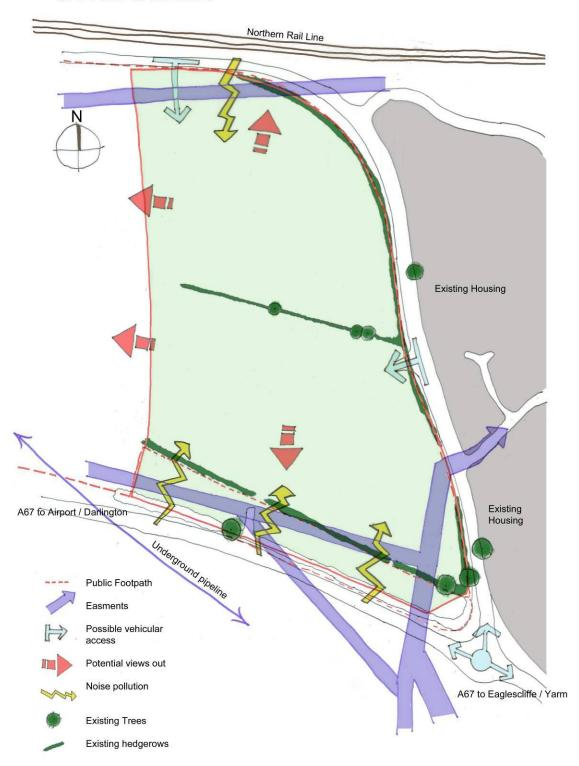
13/2184/OUT – Urlay View, Eaglescliffe

Appendix Ref 1 – Site and Surroundings



SITE CONSTRAINTS

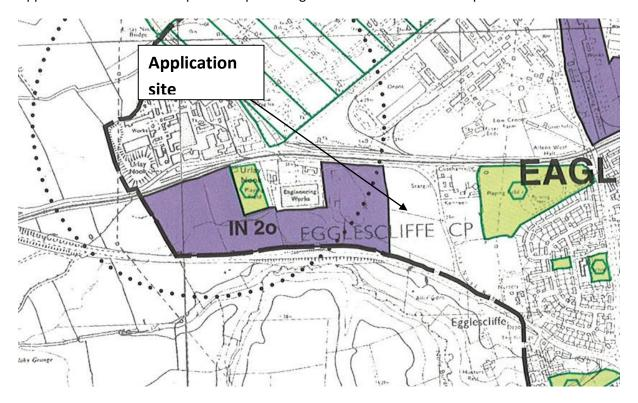


Appendix Ref: 3. - . Indicative Site Layout of the Northern Section (showing open space provision)



13/2184/OUT – Urlay View, Eaglescliffe

Appendix. 4 – Local Plan Proposals map showing the defined limits of development



13/2184/OUT – Urlay View, Eaglescliffe

Appendix.5 –Core Strategy Strategic Diagram

